PARKS AND
RECREATION
MASTER PLAN

BOS Meeting

May 19, 2022





Agenda

- 1. Project Team Introduction
- 2. Project Overview
- 3. Presentation
- 4. Listening and Discussion
- 5. Closing Remarks and Next Steps



Project Team

Melissa Maltese

Director of Recreation and Community Services | Town of East Windsor Mmaltese@eastwindsorct.com

Joseph Sauerhoefer

Deputy Director of Public Works | Town of East Windsor jsauerhoefer@eastwindsorct.com

Randall Collins

Project Manager | BETA Group Inc.

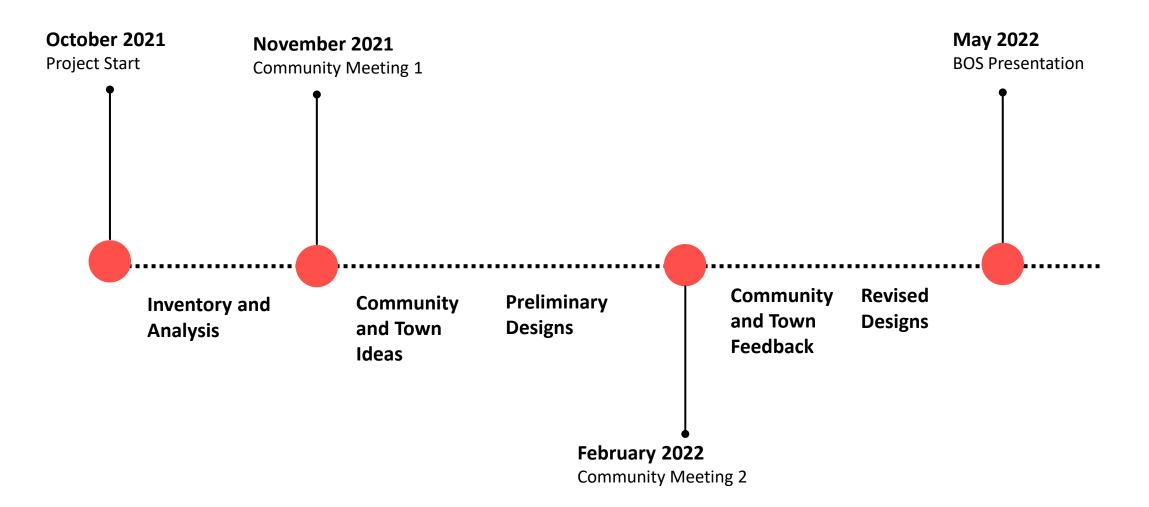
Nate Socha

Landscape Architect | BETA Group Inc.





Project Schedule





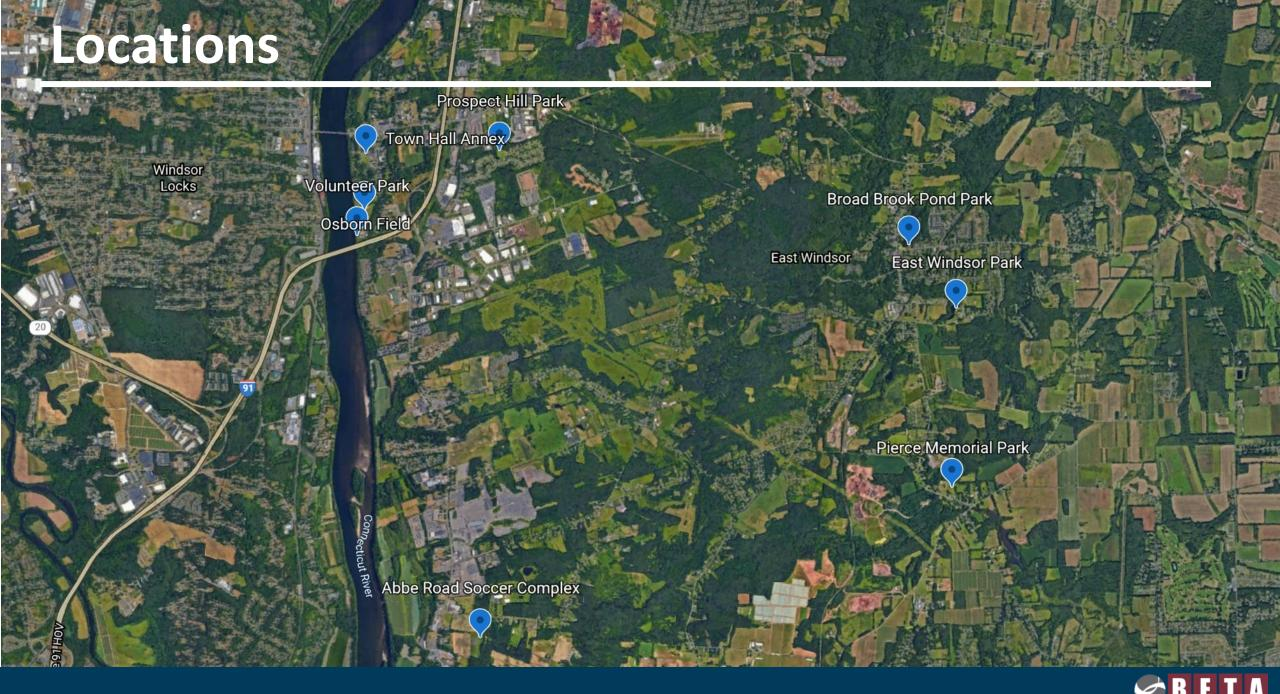
Masterplan Scope

• The project includes 7 parks, encompassing playgrounds, tennis courts, multiple sports fields, splashpad, dog park and swimming area.

East Windsor Park
Osbourne Park
Broad Brook Pond Park

Prospect Park
Town Hall Annex
Pierce Memorial Park

Volunteer Park
Abbe Road Complex





Town of East Windsor Goals

- Develop a parks and recreation mission
- Review current conditions and challenges
- Identify community needs
- Develop short-term and long-term goals
- Produce a masterplan for the project areas













15 Map Image Credit: Nearmap Scale: 1" = 80'-0" lo 80 160

Goals:

- 1. Realign entrance to improve vehicular site lines
- 2. Widen existing field to be used for larger soccer games; regrade edge as needed. Orient for northsouth to minimize the effect of a setting sun on players and install irrigation system.
- 3. Provide core campus to park
- 4. Develop path/trail network around park
- 5. Incorporate adult fitness areas along trail system
- 6. Enhance central gathering plaza with relocated horseshoes and room for corn-hole and bocce.
- 7. Improve parking areas
- 8. Evaluate and renovate existing buildings
- 9. Provide screening adjacent to neighbors
- 10. Allow existing lawn area to re-naturalize and low mow to reduce maintenance time.
- 11. Develop enhanced performance lawn area
- 12. Provide loading and turnaround area
- 13. Screen stockpile area
- 14. Develop rental birthday party area
- 15. Coordinate dredging of pond with site improvements
- 16. Provide new playground adjacent to skate park
- 17. Develop interim multi-use field







Scale: 1"=60'-0"

60 120





Goals:

- 1. Provide paved loop path connecting the ADA parking lots to the fields, amenity areas, courts, restroom, and playground
- 2. Provide ADA access to restrooms and concession
- 3. Repair pavilion and improve access
- 4. Provide crosswalks and WCR access to Volunteer Park from Osbourne Field
- 5. Continue to improve lawn at existing infields
- 6. New pickle ball courts
- 7. Provide new universal access playground
- 8. Allow wet area to revert back to meadow to reduce maintenance
- 9. Improve parking areas
- 10. Adjust grading near basketball court

Scale: 1"=60'-0"

240



Map Image Credit: Nearmap





Map Image Credit: Nearmap

North

Scale: 1"=60'-0"

60 120





5. Provide ADA access to restrooms













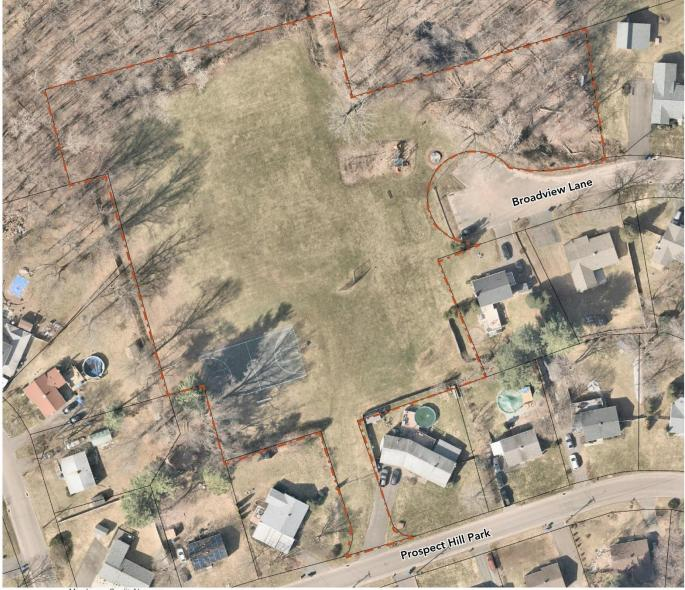


Goals:

- 1. Develop into multi-use fields
- 2. Incorporate pickle ball markings onto court creating multi-use court
- 3. Enhance gateway into park
- 4. Provide accessible path
- 5. Provide ADA parking
- 6. Update flagpole
- 7. Provide universal accessible playground
- Enhance seating/ picnic area
- 9. Remove backstop and fencing



30



Map Image Credit: Nearmap



North



Scale: 1"=30'





Goals:

- 1. Improve parking and sidewalk areas
- 2. Provide new universal access playground
- 3. Incorporate pickle ball marking on to basketball court creating multi-use court
- 4. Provide signage
- Develop seating and picnic areas
- 6. Allow wet area to revert back to meadow to reduce maintenance
- 7. Provide paved path connecting the ADA parking lots to the fields, courts and playground
- 8. Incorporate fitness areas adjacent to playground
- 9. Continue to improve lawn for multi-use field

North



Scale: 1"=30'

30









School Street Main Street 2 Expand 5 playground Picnic Bench 3 6 Multi-use Field Map Image Credit: Nearmap North

Goals:

- 1. Provide sidewalk along Dean Street and School Street
- 2. Provide signage
- Provide paved path Dean Street to Main Street
- Develop seating and picnic areas
- Provide new universal access playground
- 6. Continue to improve lawn for multi-use field
- 7. Remove old swing set, develop low mow area with new trees
- Provide access path for seasonal ice rink

120



Map Image Credit: Nearmap

Scale: 1"=20'-0"

North

0 20 40



6 **Depot Street**

Goals:

- 1. Provide new benches
- 2. Provide accessible fishing dock
- 3. Develop accessible parking for fishing area
- 4. Provide accessible walk
- 5. Update gazebo
- 6. Develop a boat loading ramp adjacent to boat launch
- 7. Provide community lockable kayak/canoe storage rack
- 8. Coordinate dredging of pond with site improvements

Map Image Credit: Nearmap



North

Scale: 1"=20'-0"

Thank You

For questions and concerns contact:

Melissa Maltese

Director of Recreation and Community Services | Town of East Windsor Mmaltese@eastwindsorct.com

